

PLANTHE PARK!

Mountain Gate Park Recreation and Revitalization

Antelope Valley RPAC

https://monocounty.ca.gov/rpac-antelope-valley/page/plan-park

October 7, 2021 6:30PM







Public Outreach Strategy



Mailers: Mailers were distributed to all postal routes in Walker and Coleville including meeting dates, survey info and how to provide comments.

Survey:

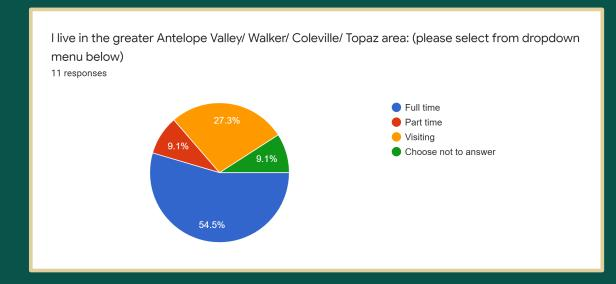
Paper and <u>Digital</u> surveys were available for individuals and organizations to complete and return. The deadline for submission was extended to September. Paper surveys were available for pick up/drop off at the Walker General Store. 400+ surveys were mailed.

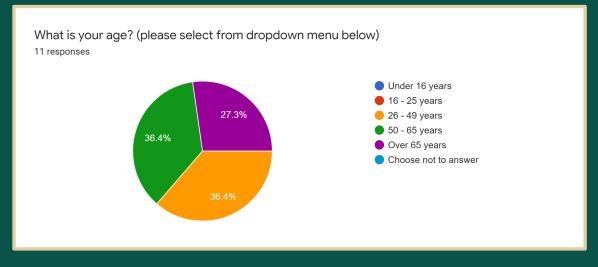
Website:

https://monocounty.ca.gov/rpac-antelopevalley/page/plan-park

Public Outreach Results

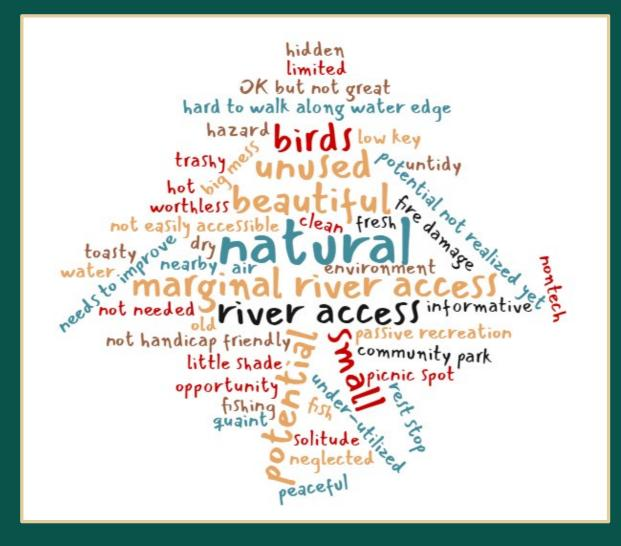
- 16 Digital Survey
 Responses
- 12 Paper Survey
 Responses
- 10 Participants @ Planning Meeting #1
- 9 Participants @ Site Visit








Existing Conditions & Desired Attributes





Broad support & agreement

- Trail for walking and biking throughout park
- Easier access to the river & fewer barriers to the water
- Safe non-motorized connection to the park from Walker
- Prioritizing natural landscape, native plants and wildlife habitat

Broad opposition

- Camping particularly car or RV camping
- Loud or large group activities
- Crowds

- Shooting sports
- Motorized/ATV use within the park

Other topics

Other ideas with at least moderate support

"City park" uses & developed recreation

Parking

Other concerns

Core park elements

- Well-designed & sustainable trail system for walking and bicycling
 - Branches or loops for different purposes through route for bikes, walking near the water,
 etc.
- Access point at Eastside Lane, near intersection with 395
 - Designed for walking and biking
 - Set-backs and buffering from Eastside Lane & private parcel
- Natural landscape & river/fisheries improvements
 - Native plantings, shade trees
 - Removal of invasive species and revegetation where necessary
 - River function & fishery sustainability



Other potential improvements

- Seating along trail shaded locations and where it could be used for ADA fishing access
- Improvements to ADA fishing platform and adjacent parking to improve function
- Limited new parking for accessibility and new entry points
- Interpretive/educational signage
- Clearer directional signage off 395
- Dog park/fenced area for off leash dogs
- Drinking water consider feasibility of a well on site
- Put-in/take-out for boats and kayaks
- Inclusion of new channels, ponds if feasible. Water source must be determined (well, non-consumptive use of river water, etc.)
- Disc golf



Not included due to lack of support

- Beach volleyball
- Mini golf
- Skate park
- Bicycle skills course/pump track
- Sprinkler/splash park

Contact Information & Next Steps

Website:

https://monocounty.ca.gov/rpac-antelope-valley/page/plan-park

Matthew Paruolo Eastern Sierra Sustainable Recreation Coordinator mparuolo@mono.ca.gov 760.616.4054

